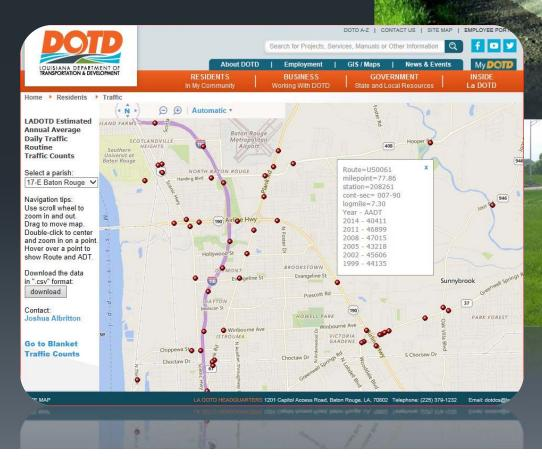
Traffic Data Management Using GEOCOUNTS®

Presented by Joshua P. Albritton

Who We Are... What We Do...





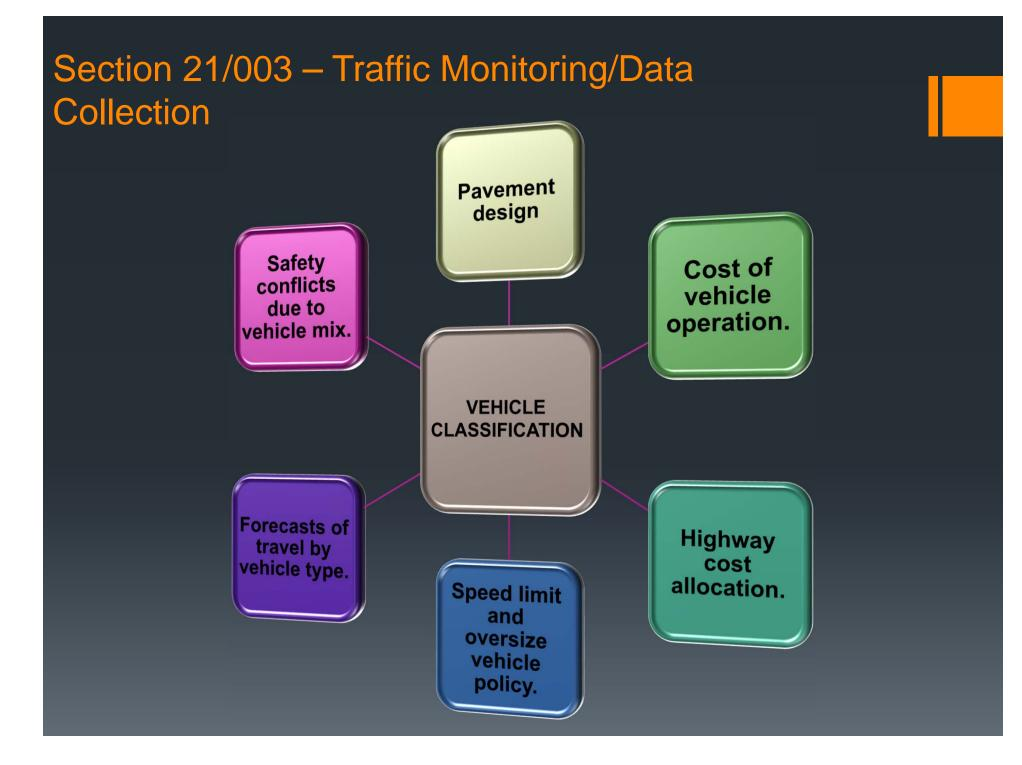
TRAFFIC VOLUME

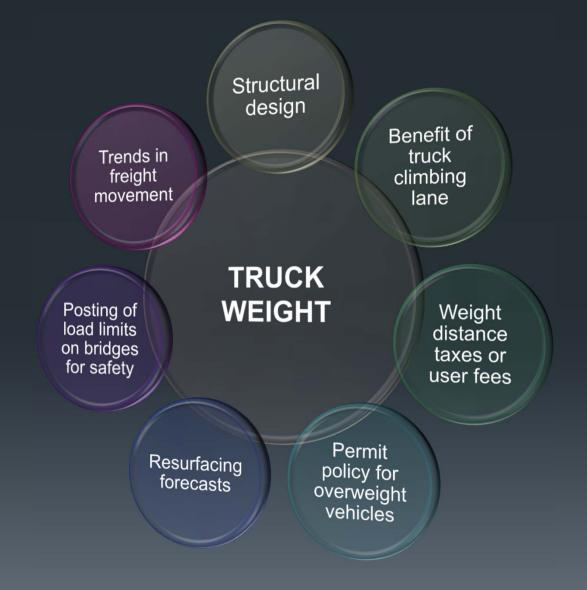
VEHICLE CLASSIFICATION

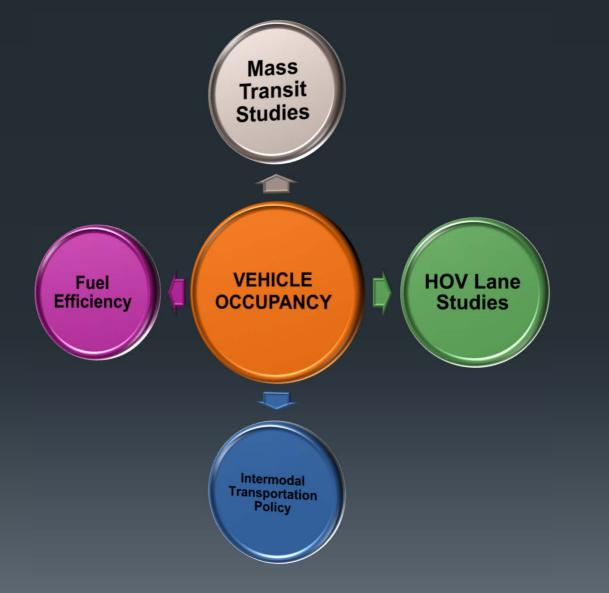
TRUCK WEIGHT

VEHICLE OCCUPANCY









Ways we collect traffic data:

- Continuous Count Stations (CCS or Permanent) Collections
 - Side-firing Radars or Loop Detectors
 - ♦ 365-Days, 24/7
 - Volume Count by Hour (Vehicle Classification FUTURE)
 - All Lanes of Travel with Per-lane Data
 - In Both Directions
- Routine Collections (State Maintained/On-System Roadways)
 - Collected every 3-Years per parish
 - Short-duration, 48-hour Volume Counts
 - Single Road Tube Setup
 - Total Volume Count (Time-Stamped Data FUTURE)
 - All Lanes of Travel in Both Directions

Ways we collect traffic data (cont'd):

- Vehicle Classification
 - Collected Every 3-Years Per Parish
 - Short-duration, 48-hour Volume
 - Double road tubes (2-tube setup)
 - Total Volume Count per Lane
 - In Both Directions
- Blanket (Local/Off-System Roadways) Collections
 - Collected every 10-Years per parish
 - Short-duration, 48-hour Volume
 - Single road tube
 - Total Volume Count
 - All Lanes of Travel in Both Directions

Ways we collect traffic data (cont'd):

- Weigh-In-Motion (WIM) Collections
 - Collected Statewide Yearly at Various Predetermined Locations
 - Approximately 25-30 Sites Per Year
 - Short-duration, 48-hour Vehicle Weight and Classification
 - Piezoelectric Sensor (Determines Weight)
 - Calibrated Every Year at Weigh Station
 - Single-Outside Lane Installation
- Exit Ramp Vehicle Classification Collections

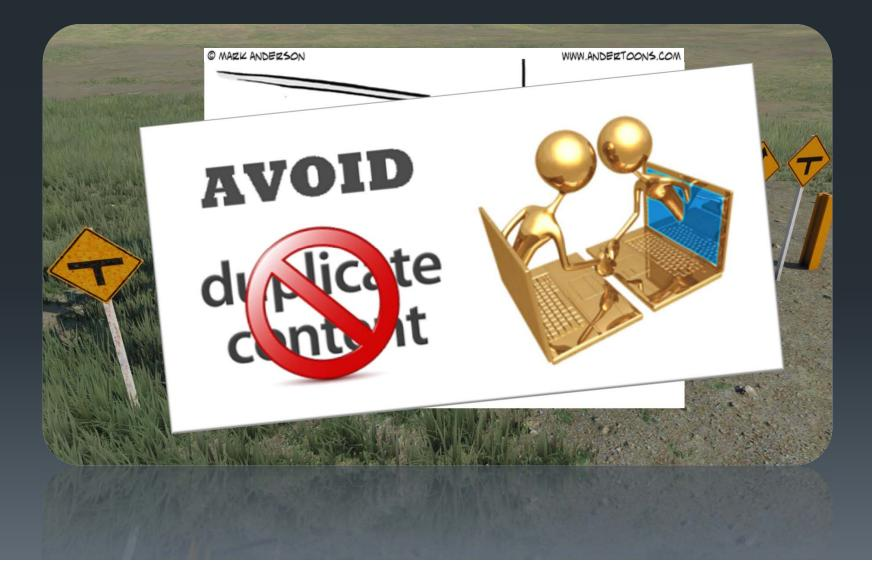


- Collected on a 6-Year Cycle (Whole State)
- Short-duration, 48-hour Double Road Tubes (2-tube setup)
- Total Volume Count and Vehicle Classifications

Statewide Collaboration



Statewide Collaboration



http://geocounts.com

Tumme

GEOCOUNTS®

geocounts

"DIRECT SUPPORT FOR COUNTING EQUIPMENT"

GET STARTED

Sign-in/Create New Account





Create a free account

First Name	Last name
Email	
Password	Re-type password
Organization	

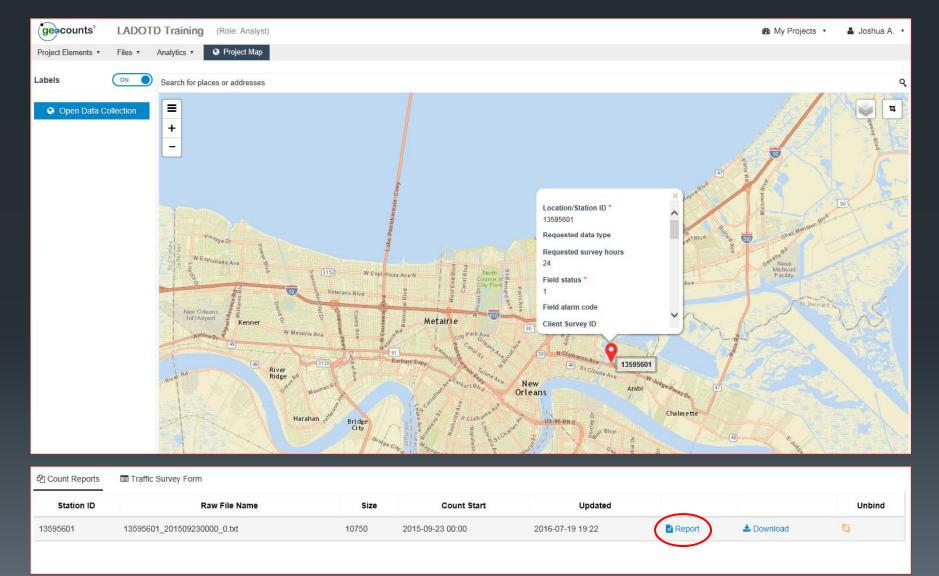
Louisiana DOTD

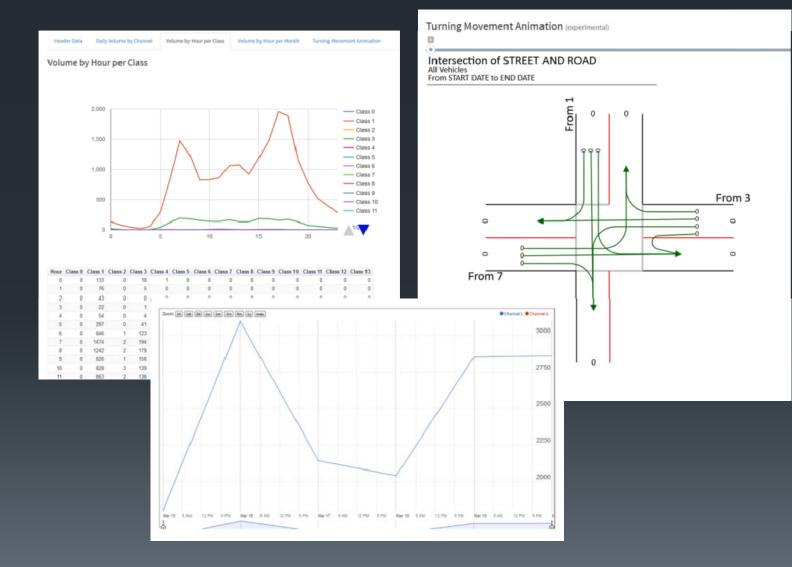
I've read the privacy policy, terms and conditions document

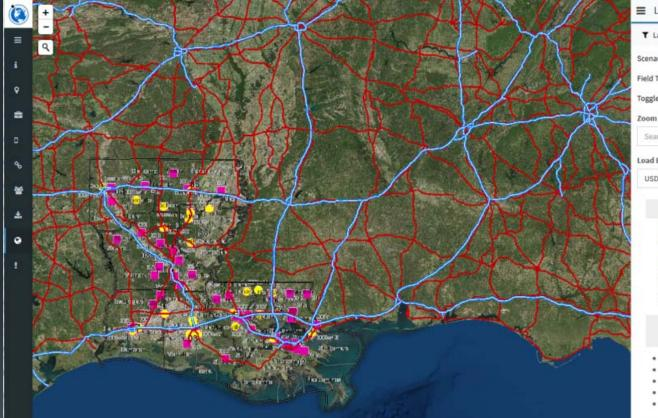
Create your GEOCOUNTS account

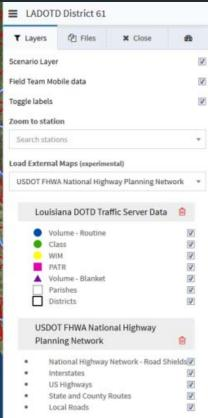
Already have an account? Login

geocounts	LADOTD Training (Role: And	8 My Projects •	🎍 Joshua A. 🔹						
Project Elements •	Files Analytics Project	Лар							
i Summary	Team Control Contro Control Control Control Control Control Contro	E Forms % Cl	ssifications	O Timelines					
📽 Project Team									
Team Member Name			Organization				Role		
Dan Seedah		Tran	metric			Manager			
Rina Patolilic		Louis	ana DOTD			Analyst			
Cristine Gowland		Louis	ana DOTD			Analyst			
Joshua Albritton		Louis	ana DOTD			Analyst			
LaDarien Beene		Traffi	and Parking	g Surveys		Analyst			
Candis Washingto	n	Louis	ana DOTD			Analyst			
John Fu		Louis	ana DOTD			Analyst			
George Chike		Louis	ana DOTD			Analyst			
Amanda DeBlanc		Trans	metric			Analyst			
Hong Zhang		Louis	ana DOTD			Analyst			
Todd Garofalo		Louis	ana DOTD			Analyst			









Public View with External Map Overlays

Traffic Data Management Using GEOCOUNTS



Presentation Finished.

Any questions?

GEOCOUNTS® http://geocounts.com

Joshua.Albritton@la.gov

